Surname	Centre Number	Candidate Number
Other Names		0



GCSE - NEW

C111U20-1





GEOGRAPHY A – Component 2 Environmental and Developmental Issues

TUESDAY, 5 JUNE 2018 - AFTERNOON

1 hour 30 minutes

For Examiner's use only			
Question	Maximum Mark	Mark Awarded	
1	34		
2	34		
SPaG	4		
either 3	16		
or 4	16		
Total	88		

ADDITIONAL MATERIALS

In addition to this paper you may use a calculator and a ruler if required.

INSTRUCTIONS TO CANDIDATES

Answer both questions in Section A.

Answer one question in Section B.

Use black ink or black ball-point pen. Do not use pencil or gel pen. Do not use correction fluid.

Write your name, centre number and candidate number in the spaces at the top of this page.

Write your answers in the spaces provided in this booklet.

If additional space is required you should use the lined pages at the end of this booklet. The question number(s) should be clearly shown.

INFORMATION FOR CANDIDATES

The number of marks is given in brackets [] at the end of each question.

Your ability to spell, punctuate and use grammar and specialist terms accurately will be assessed in your answer to question 2 (e).



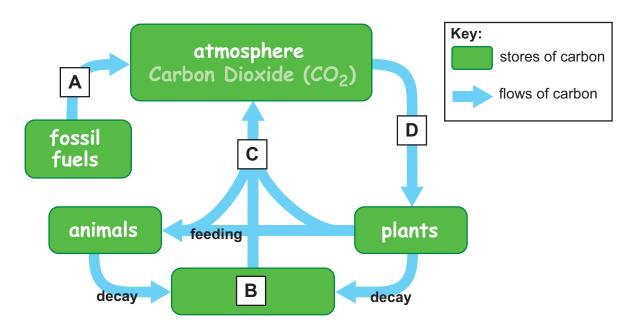
SECTION A: CORE THEMES

Answer all of the questions in this section.

CORE THEME 5: Weather, Climate and Ecosystems

1. (a) The carbon cycle consists of a series of stores and flows. Study Figure 5.1.

Figure 5.1 – The Carbon Cycle



(i) Add the correct letters from Figure 5.1 to the table below. Each letter corresponds to part of the carbon cycle. [4]

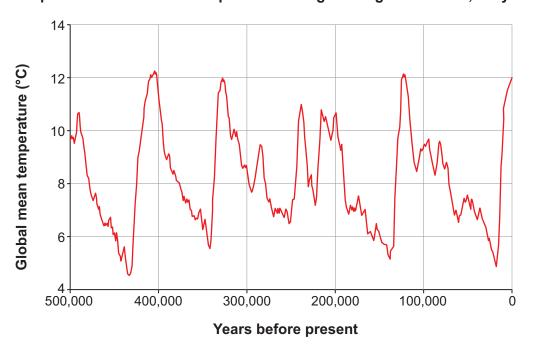
Part of the Carbon Cycle	Letter
Respiration	
Photosynthesis	
Burning	
Decomposers	

(ii)	The carbon cycle can be affected by human activities. Describe one human activities can affect the carbon cycle.	ty that [2]
• • • • • • • • • • • •		· · · · · · · · · · · · · · ·



(b) One feature of climate is temperature. Study Graph 5.2 below.

Graph 5.2 - Global mean temperature change during the last 500,000 years



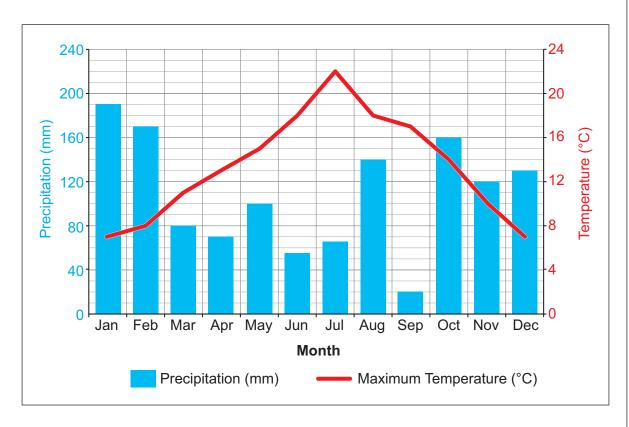
(1)	years.	[4]
•••••		
••••••		
(ii)	Explain one natural cause of climate change.	[2]
•••••		



Turn over.

(c) Study Graph 5.3 below.

Graph 5.3 – Rainfall and temperature in the UK (2014)



(i) Tick (/) two correct statements below. Three of the statements are incorrect. [2]

Feature on graph	Tick (✓) two
The warmest month of the year is August.	
There is twice as much rainfall in August as in April.	
The annual temperature range is 22°C.	
The annual rainfall range is 170 millimetres.	
The annual rainfall range is 120 millimetres.	



© WJEC CBAC Ltd.

(C111U20-1)

Climate varies in different parts of the UK. Explain why.

(ii)

Examiner only

[6]



© WJEC CBAC Ltd. (C111U20-1) Turn over.

C111U201

(d) Study Table 5.4 below.

Table 5.4 – Maximum wind gusts recorded during Storm Frank (December 2015)

Location	Maximum wind gust (mph)
South Uist	85
Altnaharra	79
Magilligan	78
Fair Isle	78
Loftus	77
Isles of Scilly	75
Tiree	75

(i)	What is the median value for maximum wind gusts?	[1]
	mph	
(ii)	Give one limitation of using mode for the data in Table 5.4.	[1]
•••••		
(111)	Give one reason why low pressure systems cause high wind speeds.	[2]
(iv)	Describe one impact that high wind speeds can have on people.	[2]
•••••		
•••••		•••••••••••••••••••••••••••••••••••••••
•••••		· · · · · · · · · · · · · · · · · · ·



BLANK PAGE

PLEASE DO NOT WRITE ON THIS PAGE



(e) Low pressure systems can bring hazards such as hurricanes and tropical cyclones. Study the information in the Resource Box below.

Resource Box – Information about Haiti

- Haiti had a population of 10.5 million people in 2015.
- In 2015, Haiti had a GNI per capita of US\$1,760 compared to US\$40,610 in the UK.
- Hurricane Matthew affected Haiti in October 2016.
 - Over 1000 people were killed and 1.4 million were left in need of aid.
 - Following the hurricane there was an outbreak of cholera. This is a disease that occurs when raw sewage enters the water supply.
 - Entire coffee and cocoa plantations were destroyed.
 - One hospital was destroyed and four were damaged.

Photo 5.5 – Damage to housing





Photo 5.6 – Damage to crops



© WJEC CBAC Ltd.

_	
ò	
Ñ	
\supset	
$\overline{}$	
7	,
Ò	ò

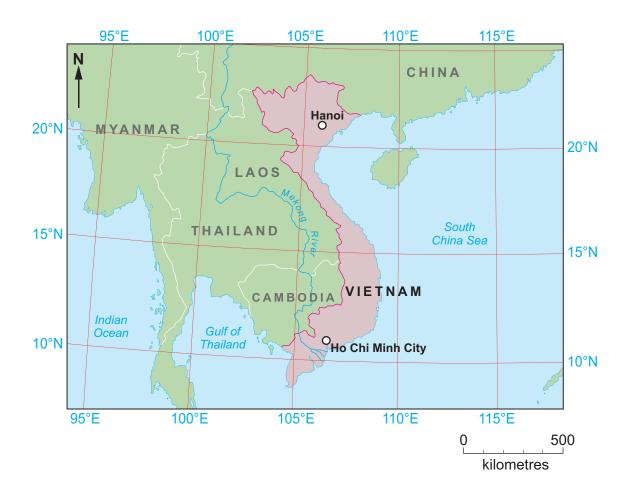
'H he	'Haiti is unable to respond to the damage caused by low pressure systems unless it has help from richer countries.'	
To to	what extent do you agree with this statement? Refer to evidence in the Resource Box support your answer. [8]	
•••••		
•••••		
	End of Question 1	



CORE THEME 6: Economic Development and Resource Issues

2. (a) Global patterns of trade contribute to inequalities between and within countries. Study Map 6.1 below.

Map 6.1 - the location of Vietnam: A Newly Industrialised Country (NIC) in South East Asia



(i) Circle the correct answers in the passage below.

[3]

Vietnam is located to the north / east / west of the South China Sea.

Hanoi is the capital city. It is located 107 / 21 / 19 degrees north of the equator.

Hanoi is 800 / 1100 / 1400 kilometres from Ho Chi Minh City.



(ii) Read the terms and definitions below. Add the correct letter to each definition. One term is incorrect. [3]

Terms	Letter
Trade bloc	А
Tariffs	В
Exports	С
Quotas	D

Definition	Letter
Taxes on imports, which make foreign goods more expensive.	
A group of countries who have agreements to trade with each other.	
Limits on the amount of goods a country can import.	

(b)	(i)	There are many multinational companies (MNCs) in NICs such as Vietnam. State two advantages for MNCs of locating in NICs.						
		Advantage 1						
		Advantage 2						
	(ii)	Explain two disadvantages caused by MNCs locating in NICs.	[4]					

	••••							

	*******		••••••					
	•••••							



2 =

(c) (i) As NICs become more developed, income inequalities between rich and poor people sometimes increase. Study the information in Table 6.2.

Table 6.2 – Income inequalities in Vietnam

	Increase in income between 1988 and 2011 (US \$)
Poorest 10% of the population	65
Richest 1% of the population	11,830

By how many times has the income of the richest 1% increased compared to the poorest 10%? Show your working in the box below. [2]

Answer:		
Answer:		

(ii) Fair trade can help reduce inequalities in NICs. Tick (✓) **one** statement in the box below that best describes fair trade. [1]

	Tick (✓)
The money paid to producers is based on prices on the world market.	
When trade takes place without any restrictions.	
The money paid to producers is guaranteed regardless of prices on the world market.	



Explain why fair trade helps reduce inequalities in NICs such as Vietnam.

Examiner only

[6]

(iii)

© WJEC CBAC Ltd. (C111U20-1) Turn over.

C111U201

Examiner only

	(d)	(i)	There can be an increased demand for water as NICs develop. Give two factors that cause this increased demand. [2]
			1
			2
	((ii)	Countries such as Vietnam often experience conflicts over the use of water resources. Study Graph 6.3.
			Graph 6.3 – Use of water in some countries in South East Asia
	Myann	nar	KEY Agriculture
	Cambo	dia	Domestic
Country	Thaila	and	Industry
ပိ	La	aos	
	Vietn	am	
		0	0 10 20 30 40 50 60 70 80 90 100% **We usage* Describe the differences in use of water in Vietnam compared to Thailand. [3]



BLANK PAGE

PLEASE DO NOT WRITE ON THIS PAGE



(e) The River Mekong flows through six countries before reaching the sea in Vietnam. Study the information in the Resource Box below.

Resource Box – Information about the River Mekong

Photo 6.4 – Water from the River Mekong is used to irrigate fields. These fields, in Cambodia, are growing flowers.



Photo 6.5 – The River Mekong in flood, Cambodia



Map 6.6 - Dams along the River Mekong





© WJEC CBAC Ltd.

only

Examiner Resource Box continued Graph 6.3 – Use of water in some countries in South East Asia **KEY** Myanmar Agriculture Cambodia Domestic Industry Country Thailand Laos Vietnam 10 20 30 40 50 60 70 80 90 100% % usage Evaluate the sustainability of building dams along the River Mekong. Refer to evidence in the Resource Box to support your answer. Your ability to spell, punctuate and use grammar and specialist terminology accurately will be assessed in your answer to this question.



	Examine only
	•••••
End of Question 2	
Life of Question 2	







SECTION B: OPTIONS

Answer **one** question in this section. Choose either Question 3 (Theme 7) OR Question 4 (Theme 8)

THEME 7: Social Development Issues

3.	(a)	Low on th	levels of social development in regions such as sub-Saharan Africa have an impact le lives of people.
		(i)	Describe one way in which low levels of education can have an impact on the lives of girls . [2]
		(ii)	Explain why economic factors cause high birth rates in regions such as sub-Saharan
			Africa. [4]
		•••••	



Examiner only

(b) Study the Maps 7.1 and 7.2 below. They show the location of Sierra Leone, a country in sub-Saharan Africa.

Map 7.1

SIERRA
LEONE AFRICA

Equator

Ocean

Tropic of
Cancer

Cancer

Tropic of
Cancer

Tropic of
Cancer

Tropic of
Cancer

Map 7.2



(1)	Describe and 7.2.	tne	location	of Sierra	Leone	within	Africa.	Use	evidence	from	Maps	[2]



(ii) Sierra Leone faces health care issues such as malaria. Study the information in the Resource Box below.

Resource Box - Information about Sierra Leone

- In 2015, the GNI per capita in Sierra Leone was US\$1,560 compared to US\$40,610 in the UK.
- Sierra Leone has a good network of dirt roads connecting rural villages. These roads may not be accessible during the rainy season.
- · The rainy season is from June to October.
- The population of Sierra Leone is approximately 6 million people.
- In 2013 there were 1.7 million cases of malaria.
- In 2013 approximately 4,500 people died from malaria.

Photo 7.3 – Standing water is a breeding ground for mosquitoes



Photo 7.4 – UNICEF Campaign poster from Sierra Leone





© WJEC CBAC Ltd.



THEME 8 – Environmental Challenges

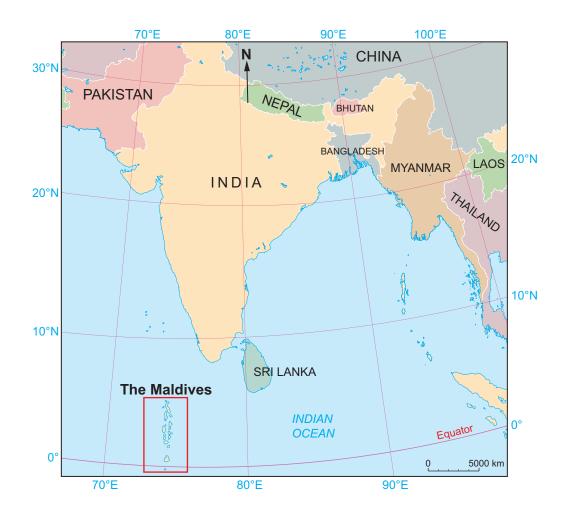
			G
			If you have answered question 3, do not answer this question.
4.	(a)	Clim	ate change has impacts on the environment.
		(i)	Describe one way in which climate change is having an impact on the natural environment. [2]
		(ii)	Explain why people have different views about how best to manage climate change in the UK. [4]



Examiner only

(b) Study Map 8.1 below. The Maldives are a group of low lying islands.

Map 8.1 – The location of the Maldives



(i)	Describe the location of	the Maldives. Use e	evidence from Map 8.1.	[2]
• • • • • • • • • • • • • • • • • • • •				
•••••				



© WJEC CBAC Ltd. (C111U20-1) Turn over.

(ii) The Maldives are experiencing the effects of climate change. It is a popular tourist destination.

Resource Box – Information about the Maldives

- In 2015, the GNI per capita in the Maldives was US\$11,480 compared to US\$40,610 in the UK.
- The population of the Maldives is approximately 375,000.
- In 2015, approximately 1,250,000 tourists visited the Maldives.
- Seaplane and speedboat are popular types of transport for tourists visiting the island.
- Popular tourist activities include water sports and scuba diving.

Photo 8.2 - Beach resort in the Maldives



Photo 8.3 – Shallow coral reef with hotel rooms built on stilts, Maldives





© WJEC CBAC Ltd.

Do you agree that tourism can be developed sustainably in the Maldives? Justify your answer by referring to evidence in the Resource Box.	[8]
	· · · · · · · · · · · · · · · · · · ·
	······································
	······································
	······································
	•••••••••••••••••••••••••••••••••••••••
	······································
	· · · · · · · · · · · · · · · · · · ·
	······································
	•••••••••••••••••••••••••••••••••••••••
	······································
	······································
	······································
	······································
	······································
End of Question 4	



END OF PAPER



PLEASE DO NOT WRITE ON THIS PAGE



Question number	Additional page, if required. Write the question number(s) in the left-hand margin.	Exam onl
-		\dashv
		· · · · · · · · · · · ·



Question number	Additional page, if required. Write the question number(s) in the left-hand margin.	Examine only



Question number	Additional page, if required. Write the question number(s) in the left-hand margin.	Examiner only





